Biogeosciences, 18, 5223–5230, 2021 https://doi.org/10.5194/bg-18-5223-2021 © Author(s) 2021. This work is distributed under the Creative Commons Attribution 4.0 License.





Persistent impacts of the 2018 drought on forest disturbance regimes in Europe

Cornelius Senf 1 and Rupert Seidl 1,2

¹Ecosystem Dynamics and Forest Management Group, Technical University of Munich, Hans-Carl-von-Carlowitz-Platz 2, 85354 Freising, Germany

Correspondence: Cornelius Senf (cornelius.senf@tum.de)

Received: 4 May 2021 – Discussion started: 6 May 2021

Revised: 6 August 2021 – Accepted: 30 August 2021 – Published: 27 September 2021

Abstract. Europe was affected by an extreme drought in 2018, compounding with an extensive heat wave in the same and subsequent years. Here we provide a first assessment of the impacts this compounding event had on forest disturbance regimes in Europe. We find that the 2018 drought caused unprecedented levels of forest disturbance across large parts of Europe, persisting up to 2 years post-drought. The 2018 drought pushed forest disturbance regimes in Europe to the edge of their past range of variation, especially in central and eastern Europe. Increased levels of forest disturbance were associated with low soil water availability in 2018 and were further modulated by high vapor pressure deficit from 2018 to 2020. We also document the emergence of novel spatiotemporal disturbance patterns following the 2018 drought (i.e., more and larger disturbances, occurring with higher spatiotemporal autocorrelation) that will have long-lasting impacts on forest structure and raise concerns about a potential loss of forest resilience. We conclude that the 2018 drought had unprecedented impacts on forest disturbance regimes in Europe, highlighting the urgent need to adapt Europe's forests to a hotter and drier future with more disturbance.

1 Introduction

Europe was affected by a severe drought in 2018, characterized by extreme and persistent soil moisture deficits (Peters et al., 2020) and intense heat in 2018 and the following years. The event was consistent with emerging climatic extremes under global change, characterized by prolonged

precipitation-free periods coinciding with elevated water loss due to high temperatures during heat waves (Ault, 2020). Such combined drought and heat events are thought to be major drivers of forest disturbances through direct tree mortality and through facilitating insect outbreaks and wildfire (Allen et al., 2015; Brodribb et al., 2020; Seidl et al., 2020). Increased forest disturbances from drought can push ecosystems beyond their historic range of variation (Johnstone et al., 2016), leaving the "safe operating space" these systems have functioned in for decades to centuries. As a consequence, emerging novel drought regimes pose a substantial threat to global forest resilience (Trumbore et al., 2015; Millar and Stephenson, 2015).

In Europe, drought is considered a major driver of forest disturbance (Senf et al., 2020), with disturbance here defined as any abrupt decline in the dominant forest canopy. Increased forest disturbance and early leaf-shedding have also been reported in response to the 2018 drought (Schuldt et al., 2020; Brun et al., 2020). However, evidence remains anecdotal, and the large-scale effect of the 2018 drought on forest disturbance regimes (i.e., the prevailing spatiotemporal patterns of disturbance) in Europe remains unquantified. We here conducted a first quantitative assessment of the 2018 drought impacts on the forest disturbance regimes in Europe by providing an update of a satellite-based pan-European forest disturbance map (Senf and Seidl, 2021a) until 2020 and by analyzing changes in disturbance regimes following the 2018 drought. We hypothesized that the low soil moisture availability in 2018 and the high atmospheric water demand in 2018–2020 led to persistent increases in disturbance,

²Berchtesgaden National Park, Doktorberg 6, 83471, Berchtesgaden, Germany

which have pushed Europe's forest disturbance regimes to the edge of their past range of variation.

2 Results and discussion

We found a substantial increase (up to +500% compared to the average of 1986-2015; Fig. 1a) in forest disturbances in large parts of Europe in 2018, which spatially aligned with observed soil moisture and vapor pressure deficit anomalies in the summer of 2018 (Fig. 1b, c). The positive disturbance anomaly was persistent beyond 2018, with disturbance rates remaining considerably above average at least until 2020 (Fig. 1). The elevated levels of disturbance observed in 2019 and 2020 were significantly correlated with negative soil moisture anomalies in 2018 (Fig. 2), suggesting that the 2018 drought had persistent impacts on forest disturbances for at least 3 years. Soil moisture anomalies in 2019 and 2020 were also significantly correlated to disturbance anomalies in those years, but effects were weaker than those of the soil moisture anomalies in 2018 (Table 1). This suggests that drought conditions in 2018 were already indicative of impacts on disturbances observed in the following years. We further found a significant interaction effect between soil moisture anomalies in 2018 and vapor pressure deficit anomalies in 2019 and 2020 but not in 2018 (Fig. 2 and Table S1 in the Supplement). Specifically, we found higher positive disturbance anomalies in areas that were affected by both low soil moisture in 2018 and high vapor pressure deficit in 2019 and 2020 (Fig. 2). This result highlights the combined effect of extreme soil moisture deficits and co-occurring atmospheric dryness because of heat, which was characteristic for the drought of 2018 and the following years (Fig. 1b, c). Overall, summer soil moisture and vapor pressure deficit anomalies alone explained 11.5 % of the total continental-scale variance in disturbance anomalies for 2018–2020. Yet, we note that there is remaining variability in disturbance not explained by drought and likely related to forest management (Sebald et al., 2021; Senf and Seidl, 2021b), structural drivers (Seidl et al., 2011), and local processes not considered in this analysis (i.e., topography; Senf and Seidl, 2018; Albrich et al., 2020).

Based on our assessment, we estimate that approximately 1.56×10^6 ha of forest was disturbed in Europe in 2018 and that 4.74×10^6 ha was disturbed over the period 2018–2020. This is an average annual surplus of $\sim 360\,000$ ha for 2018–2020 compared to the average disturbed area in 1986–2015. The strongest increase in forest disturbances was observed in central Europe (Fig. 3; mostly Germany, Czechia, and Austria; Table S2 in the Supplement) and eastern Europe (Fig. 3; Belarus and Ukraine; Table S2). Yet also in northern Europe disturbance rates were among the highest observed over the past 35 years (Fig. 3). In contrast, canopy disturbance rates in western and southern Europe (i.e., areas not as strongly af-

fected by the extreme drought of 2018; Fig. 1b, c) remained within their recent range of variation (Fig. 3).

The persistent and widespread increase in forest disturbances after the 2018 drought suggests that – in addition to direct drought-related tree mortality (Choat et al., 2018) indirect drought effects in the subsequent years were a major driver of increased disturbances. A particularly important indirect drought effect is the facilitation of insect disturbances (Allen et al., 2015; Seidl et al., 2017). In central and eastern Europe, large-scale outbreaks of bark beetles (mostly Ips typographus L.) led to a strong increase in infested conifers after 2018. According to national felling statistics, drought and insect activity nearly brought regular forestry to a halt in these regions, with at least 50 % (Austria and Germany) and up to > 90 % (Czechia) of all harvests in 2019 being related to salvage logging (Knížek and Liška, 2020; Destatis, 2020; BMLRT, 2020). Widespread bark beetle mortality also explains the strong increase in forest disturbances in Belarus and Ukraine, where *Ips acuminatus* Gyll. caused widespread pine dieback (Food and Agricultural Organization of the United Nations, 2018). In addition to biotic disturbances, fire activity also increased in the areas affected by the 2018 drought. For example, Finland, Sweden, and Norway experienced the highest fire activity on record in 2018, and sharp increases in area burned were also reported for many countries in central Europe (San-Miguel-Ayanz et al., 2018, 2019). Yet, fire still only plays a minor role in the current forest disturbance regimes of both central and northern Europe and was responsible for only $\sim 3 \%$ of the total area disturbed in these areas in 2018. Also, two major storm events occurred in 2018, affecting Poland and northern Italy, constituting disturbances causally not related to the 2018 drought but emerging in our analysis (Fig. 1). These two storms, while being the most extensive pulses of disturbances in the affected regions for many decades, only explained $\sim 80\,000\,\text{ha}$ of the $1.56 \times 10^6\,\text{ha}$ of forest disturbances recorded for 2018 in our analysis.

The persistent increase in forest disturbances reported here will have long-lasting impacts on forest dynamics in Europe. In the past decades, wind was the most important natural disturbance agent on the continent (Schelhaas et al., 2003; Seidl et al., 2014; Senf and Seidl, 2021b). The single largest forest disturbance event reported in Europe since 1850 was Storm Lothar in the winter of 1999/2000 (Gardiner et al., 2010). We show here that current forest disturbance levels exceeded this past maximum, with levels of forest disturbance being 1.42 times higher in 2020 than in the year 2000 (i.e., the year in which we record the impact of Storm Lothar). This indicates that the drought of 2018 might be responsible for one of the biggest pulses of disturbances in Europe in the past 170 years (Schelhaas et al., 2003), though we note that largescale disturbances also occurred prior to modern records on forest disturbance (Gmelin, 1787).

The recent episode of forest disturbance can have profound and long-lasting impacts on the structure of Europe's

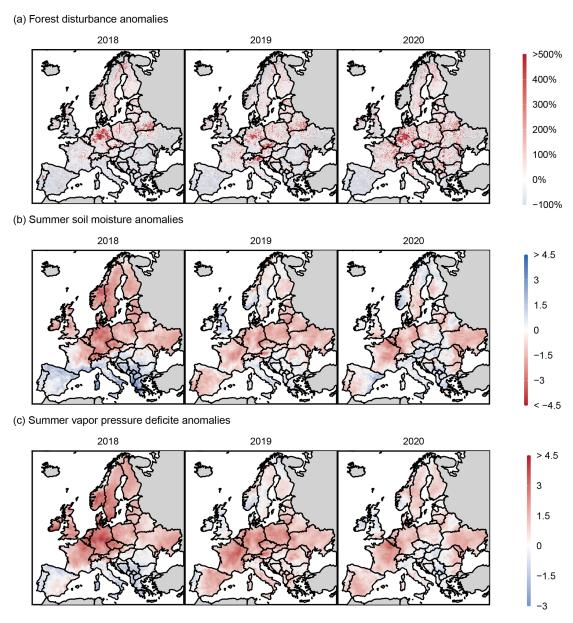


Figure 1. (a) Forest disturbance anomalies in the years 2018–2020 relative to 1986–2015, estimated from satellite-based disturbance maps across Europe. Anomalies are expressed in percent area change; that is +100% indicates a doubling of the disturbed forest area relative to the average disturbed forest area in the period 1986–2015. Anomalies were calculated at a grid of ~ 9 km. (b) Summer (JJA) soil moisture anomalies (z scores) in relation to the period 1986–2015 at the same spatial grain as (a). (c) JJA vapor pressure deficit (z scores) in relation to the period 1986–2015 at the same spatial grain as (a). Background maps are from https://gadm.org (last access: 21 September 2021).

Table 1. Competing models compared for linking soil moisture (SM) and vapor pressure deficit (VPD) anomalies with disturbance anomalies (A) across Europe. The models use soil moisture and vapor pressure deficit from different years (t). Models are compared using Akaike's information criterion (AIC), with smaller values indicating higher support of the model from the data.

Competing models	Formulation	AIC
Soil moisture from 2018 and vapor pressure deficit from 2018 throughout 2020 Soil moisture and vapor pressure deficit from 2018 Soil moisture and vapor pressure deficit from 2018 throughout 2020	$A_{i,t} \sim \text{SM}_{i, 2018} \cdot \text{VPD}_{i,t} \cdot t$ $A_{i,t} \sim \text{SM}_{i, 2018} \cdot \text{VPD}_{i, 2018} \cdot t$ $A_{i,t} \sim \text{SM}_{i,t} \cdot \text{VPD}_{i,t} \cdot t$	542 627 543 067 548 963

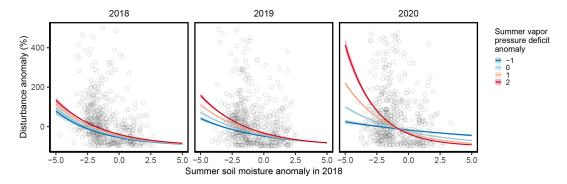


Figure 2. Relationship between forest disturbance anomaly in 2018, 2019, and 2020 (see Fig. 1) in relation to local summer (June, July, and August) soil moisture (SM) anomaly in 2018 and summer vapor pressure deficit (VPD) anomalies in the respective years. All anomalies are expressed relative to the period 1986–2015. The black dots show a sample (1%) of the raw data. Ribbons around solid lines indicate the 95% confidence interval. Note that disturbance anomalies were capped at +500 to improve visibility. A more detailed version of this figure is available as Fig. S1 in the Supplement.

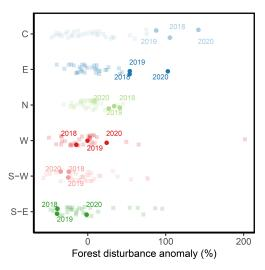


Figure 3. Forest disturbance anomalies at the regional level in reference to 1986-2015, with the years 2018-2020 highlighted. Anomalies are expressed in percent area change; that is $+100\,\%$ indicates a doubling of disturbed forest area relative to the average forest area disturbed in the period 1986-2015. Abbreviations for the regions are C (central Europe), E (eastern Europe), N (northern Europe), S-E (southeastern Europe), S-W (southwestern Europe), and W (western Europe). See Table S1 for details at the country level.

forests. Specifically, we found that not only the amount but also the size, frequency, and aggregation of forest disturbances increased beyond historic levels in 2018–2020 (Fig. 4). These attributes are of high relevance for forest dynamics as they shape forest development trajectories for decades to centuries and are determinants of the resilience of forest ecosystems (Scheffer et al., 2015; Johnstone et al., 2016). While forests have returned swiftly to their historical attractor after past large-scale perturbations (such as Storm Lothar in 1999/2000; Fig. 4), the 2018 drought has pushed forest disturbance regimes in Europe past their basin of at-

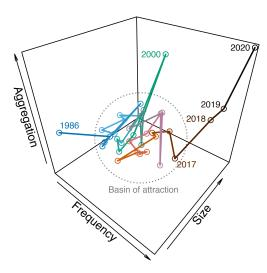


Figure 4. The development of disturbance regime characteristics in Europe's forests in the period 1986–2020. Frequency denotes the average number of disturbances per unit forest area and year, size is the 95 % quantile of the patch size distribution of disturbances, and aggregation is the average spatiotemporal autocorrelation of disturbance patches. The drought of 2018 has pushed Europe's forest disturbance regimes outside of their past basin of attraction.

traction for at least 3 consecutive years, and it remains unclear if the disturbance regime will return within the next years. A continuation of Europe's forests along this new trajectory of increasing frequency, size, and aggregation of disturbances might result in the crossing of tipping points, causing pervasive and irreversible shifts in forest ecosystem structure and functioning (McDowell et al., 2020; Anderegg et al., 2012).

We provide here a first assessment of the impacts of the 2018 drought on forest disturbance regimes in Europe. Our analyses of remote sensing data show that forest disturbance regimes in Europe have changed profoundly follow-

ing the drought of 2018 and subsequent heat waves. We note, however, that satellite-based assessments only provide a coarse-scale view of ecosystem dynamics. Further research is needed to improve our understanding of the impacts of recent drought and heat events at the local and regional scale. Our assessment can help to guide these research efforts and provide information needed to adapt forests to a hotter and drier future with more disturbance. Future projections indicate that drought events such as the one observed in 2018 will become the new normal in the near future (Samaniego et al., 2018; Toreti et al., 2019). Pulses of forest disturbance as observed in recent years are thus likely also in the coming decades. Hence, we suggest that the causes and consequences of changing forest disturbance regimes should be a key priority for science and policy.

3 Materials and methods

We updated an existing pan-European forest disturbance map based on Landsat data, originally covering the time period 1986–2016 (Senf and Seidl, 2021a), until the year 2020. The map depicts any abrupt declines in the dominant forest canopy - regardless of its cause - that are detectable at a spatial grain of 30 m, including disturbances that only remove a part of the canopy within a pixel. It does, however, not detect any changes in sub-canopy tree layers. In order to update the map until 2020, we applied the same workflow as used for creating the first version in order to ensure consistency over time. The initial map product had an overall accuracy of $87.6 \pm 0.5\%$ with a disturbance commission error of $17.1 \pm 1.6 \%$ and a disturbance omission error of 36.9 ± 0.02 %, indicating that the map is conservative (i.e., higher omission of true disturbances than commission of false disturbances). We performed a visual quality screening of the map update and did not identify any inconsistencies that might flag a rapid decrease in map accuracy for the recent years. Yet, due to a limited number of clear satellite observations in Norway for the year 2020, we identified some artifacts stemming from clouds in the final maps for Norway. To reduce bias in our analysis, we excluded data from Norway in 2020. The updated map products are available at https://doi.org/10.5281/zenodo.4570157 (Version 1.1.0).

We aggregated the disturbance map from its native 30 m resolution to a regular grid of 0.1° (\sim 9 km) by calculating the absolute annual (t) area of forest disturbed (D_{ti}) per grid cell i. From the absolute annual area disturbed we subsequently calculated the long-term average annual canopy disturbance area for the period 1986–2015 for reference ($D_{i,ref}$) in order to estimate the annual fractional anomaly A_{it} as annual forest disturbance anomaly per grid cell. The forest disturbance anomaly is the percent deviation of annual forest area disturbed relative to the long-term (1986–2015) mean. As anomalies can become unreliable when the reference

level $D_{i,ref}$ is very low (i.e., a very small absolute increase can lead to a very large anomaly in such cases), we excluded all grid cells with < 1 ha of disturbance per year on average from the analysis (excluding n = 481770 cells, representing 18% of all cells). Besides calculating anomalies for each grid cell, we also calculated them for six European regions, first aggregating annual area disturbed to the regional level and subsequently calculating the anomalies. The regions considered were eastern (Belarus, Moldova, Ukraine), central (Austria, Czechia, Germany, Hungary, Poland, Slovakia, Slovenia, Switzerland), western (Belgium, France, Ireland, Netherlands, United Kingdom), northern (Denmark, Estonia, Finland, Latvia, Lithuania, Norway, Sweden), southeastern (Albania, Bosnia and Herzegovina, Bulgaria, Croatia, Greece, Montenegro, Romania, Serbia), and southwestern (Italy, Portugal, Spain) Europe.

We also characterized changes in forest disturbance regimes in response to the 2018 drought. Specifically, we calculated the patch size of each individual disturbance patch in Europe (n > 35 million patches) as well as the disturbance frequency (expressed as number of patches per hectare forest area per year). We further characterized the spatiotemporal aggregation of disturbance patches by calculating the proportion of all disturbance patches that occurred in the same year in a 5 km radial kernel around each individual disturbance patch. A value of one indicates that all disturbances in close proximity happened in the same year as the focal patch (high spatiotemporal autocorrelation), whereas a value of zero indicates that no other disturbances occurred in the same year and in proximity to the focal patch. This measure broadly quantifies the press-pulse dichotomy of human versus natural disturbance regimes (Sebald et al., 2019). We finally aggregated all three measures to annual values across Europe by calculating the 95th quantile for patch sizes and the average of frequency and spatiotemporal aggregation. We used the 95th percentile for patch sizes instead of the average as patch size distributions are highly left-skewed with very heavy right tales, which can obscure the calculation of average patch sizes. The 95th percentile gives a better indication of the width of the patch size distribution than the average.

To assess the impacts of the 2018 drought on disturbances, we used the most recent European Centre for Medium-Range Weather Forecasts (ECMWF) ERA5-Land reanalysis data, which has a spatial resolution of 0.1° ($\sim 9 \,\mathrm{km}$) and is available from 1979 to present (Muñoz-Sabater et al., 2021). ERA5-Land has high representativeness of extremes across Europe, especially for soil moisture (Cerlini et al., 2017), which makes it highly suitable for assessing drought impacts on forest disturbances. We extracted the monthly averaged volumetric soil water content from 0 to 289 cm over June to August (Bastos et al., 2020). We scaled the data to anomalies via z transformation using the mean and standard deviation of the reference period 1986–2015 (SM $_{it}$). We further acquired mean temperature and mean dew point temperature for June to August to derive the mean summer vapor pressure

deficit following formulas described in Seager et al. (2015) (VPD_{it}). Using a log-linear model with Gaussian error distribution, we finally modeled the spatial variability in forest disturbance anomalies among grid cells (A_{it}) for the years 2018 through 2020 using soil moisture anomalies from 2018 and vapor pressure deficit anomalies from 2018 through 2020. We expected that the soil moisture anomaly of 2018 could explain disturbance anomalies in 2018, 2019, and 2020 due to legacy effects of the 2018 drought on subsequent years. Yet, we also tested models using annual soil moisture (i.e., from 2018 throughout 2020) and vapor pressure deficit from only 2018 and compared them (using Akaike's information criterion, AIC) to the initial model using solely soil moisture from 2018 and vapor pressure deficit from 2018 throughout 2020. We furthermore expected the strength of association to be significantly modulated by annual vapor pressure deficit anomalies, with simultaneously low soil moisture and high vapor pressure deficit leading to the highest disturbance anomalies (i.e., an interaction between soil moisture and vapor pressure deficit). We finally included year as a dummy variable to account for differences among years in both the average disturbance anomalies and the strength of association between predictors and response. For both the interaction of soil moisture and the inclusion of year as a dummy variable, we tested whether the model substantially improved in comparison to a more parsimonious model using AIC. All analyses were performed in the statistical software R (R Core Team, 2020).

Code and data availability. All data and code are available under https://github.com/corneliussenf/Drought2018 (last access: 21 September 2021), with a permanent version of this repository available from https://doi.org/10.5281/zenodo.5342790 (Senf, 2021a). The disturbance maps created in this research are available from https://doi.org/10.5281/zenodo.4570157 (Senf, 2021b).

Supplement. The supplement related to this article is available online at: https://doi.org/10.5194/bg-18-5223-2021-supplement.

Author contributions. CS and RS designed the research. CS conducted all analysis. CS wrote the manuscript, with comments and revision from RS.

Competing interests. The contact author has declared that neither they nor their co-author has any competing interests.

Disclaimer. Publisher's note: Copernicus Publications remains neutral with regard to jurisdictional claims in published maps and institutional affiliations.

Acknowledgements. We thank the two anonymous reviewers for improving the manuscript.

Financial support. This work was supported by the German Research Foundation (DFG) and the Technical University of Munich (TUM) in the framework of the Open Access Publishing program.

Review statement. This paper was edited by Steven Bouillon and reviewed by two anonymous referees.

References

- Albrich, K., Rammer, W., and Seidl, R.: Climate change causes critical transitions and irreversible alterations of mountain forests, Glob. Change Biol., 26, 4013–4027, https://doi.org/10.1111/gcb.15118, 2020.
- Allen, C. D., Breshears, D. D., and McDowell, N. G.: On underestimation of global vulnerability to tree mortality and forest die-off from hotter drought in the Anthropocene, Ecosphere, 6, 129, https://doi.org/10.1890/Es15-00203.1, 2015.
- Anderegg, W. R. L., Kane, J. M., and Anderegg, L. D. L.: Consequences of widespread tree mortality triggered by drought and temperature stress, Nat. Clim. Change, 3, 30–36, https://doi.org/10.1038/nclimate1635, 2012.
- Ault, T. R.: On the essentials of drought in a changing climate, Science, 368, 256, https://doi.org/10.1126/science.aaz5492, 2020.
- Bastos, A., Ciais, P., Friedlingstein, P., Sitch, S., Pongratz, J., Fan, L., Wigneron, J. P., Weber, U., Reichstein, M., Fu, Z., Anthoni, P., Arneth, A., Haverd, V., Jain, A. K., Joetzjer, E., Knauer, J., Lienert, S., Loughran, T., McGuire, P. C., Tian, H., Viovy, N., and Zaehle, S.: Direct and seasonal legacy effects of the 2018 heat wave and drought on European ecosystem productivity, Sci. Adv., 6, eaba2724, https://doi.org/10.1126/sciadv.aba2724, 2020.
- BMLRT: Holzeinschlagsmeldung über das Kalenderjahr 2019, Bundesministerium für Landwirtschaft, Regionen und Tourismus, Vienna, Austria, 2020.
- Brodribb, T. J., Powers, J., Cochard, H., and Choat, B.: Hanging by a thread? Forests and drought, Science, 368, 261, https://doi.org/10.1126/science.aat7631, 2020.
- Brun, P., Psomas, A., Ginzler, C., Thuiller, W., Zappa, M., and Zimmermann, N. E.: Large-scale early-wilting response of Central European forests to the 2018 extreme drought, Glob. Change Biol., 26, 7021–7035, https://doi.org/10.1111/gcb.15360, 2020.
- Cerlini, P. B., Meniconi, S., and Brunone, B.: Groundwater Supply and Climate Change Management by Means of Global Atmospheric Datasets. Preliminary Results, XVIII Int. Conf. Water Distrib. Syst. WDSA2016, 186, 420–427, https://doi.org/10.1016/j.proeng.2017.03.245, 2017.
- Choat, B., Brodribb, T. J., Brodersen, C. R., Duursma, R. A., López, R., and Medlyn, B. E.: Triggers of tree mortality under drought, Nature, 558, 531–539, https://doi.org/10.1038/s41586-018-0240-x, 2018.
- Destatis: Land- und Forstwirtschaft, Fischerei: Forstwirtschaftliche Bodennutzung – Holzeinschlagsstatistik, Statistisches Bundesamt, Wiesbaden, 2020.

- Food and Agricultural Organization of the United Nations: Halting bark beetles that cause pine forests dieback in Belarus and Ukraine, Food and Agricultural Organization of the United Nations, Rome, Italy, 2018.
- Gardiner, B., Blennow, K., Carnus, J.-M., Fleischer, P., Ingemarsson, F., Landmann, G., Lindner, M., Marzano, M., Nicoll, B., Orazio, C., Peyron, J.-L., Reviron, M.-P., Schelhaas, M.-J., Schuck, A., Spielmann, M., and Usbeck, T.: Destructive storms in European forests: past and forthcoming impacts, European Forest Institute, Joensuu, Finland, European Commission, 2010.
- Gmelin, J. F.: J. Fr. Gmelin's Abhandlung über die Wurmtrocknis, Leipzig, Germany, 1787.
- Johnstone, J. F., Allen, C. D., Franklin, J. F., Frelich, L. E., Harvey, B. J., Higuera, P. E., Mack, M. C., Meentemeyer, R. K., Metz, M. R., Perry, G. L. W., Schoennagel, T., and Turner, M. G.: Changing disturbance regimes, ecological memory, and forest resilience, Front. Ecol. Environ., 14, 369–378, https://doi.org/10.1002/fee.1311, 2016.
- Knížek, M. and Liška, J.: Výskyt lesních škodlivých činitelů v roce 2019 a jejich očekávaný stav v roce 2020 [Occurrence of forest damaging agents in 2019 and forecast for 2020], Forestry and Game Management Research Institute, Prague, 2020.
- McDowell, N. G., Allen, C. D., Anderson-Teixeira, K., Aukema, B. H., Bond-Lamberty, B., Chini, L., Clark, J. S., Dietze, M., Grossiord, C., Hanbury-Brown, A., Hurtt, G. C., Jackson, R. B., Johnson, D. J., Kueppers, L., Lichstein, J. W., Ogle, K., Poulter, B., Pugh, T. A. M., Seidl, R., Turner, M. G., Uriarte, M., Walker, A. P., and Xu, C.: Pervasive shifts in forest dynamics in a changing world, Science, 368, eaaz9463, https://doi.org/10.1126/science.aaz9463, 2020.
- Millar, C. I. and Stephenson, N. L.: Temperate forest health in an era of emerging megadisturbances, Science, 349, 823–826, https://doi.org/10.1126/science.aaa9933, 2015.
- Muñoz-Sabater, J., Dutra, E., Agustí-Panareda, A., Albergel, C., Arduini, G., Balsamo, G., Boussetta, S., Choulga, M., Harrigan, S., Hersbach, H., Martens, B., Miralles, D. G., Piles, M., Rodríguez-Fernández, N. J., Zsoter, E., Buontempo, C., and Thépaut, J.-N.: ERA5-Land: a state-of-the-art global reanalysis dataset for land applications, Earth Syst. Sci. Data, 13, 4349–4383, https://doi.org/10.5194/essd-13-4349-2021, 2021.
- Peters, W., Bastos, A., Ciais, P., and Vermeulen, A.: A historical, geographical and ecological perspective on the 2018 European summer drought, Philos. T. R. Soc. B Biol., 375, 20190505, https://doi.org/10.1098/rstb.2019.0505, 2020.
- R Core Team: R: A Language and Environment for Statistical Computing, R Foundation for Statistical Computing, Vienna, Austria, 2020
- Samaniego, L., Thober, S., Kumar, R., Wanders, N., Rakovec, O., Pan, M., Zink, M., Sheffield, J., Wood, E. F., and Marx, A.: Anthropogenic warming exacerbates European soil moisture droughts, Nat. Clim. Change, 8, 421–426, https://doi.org/10.1038/s41558-018-0138-5, 2018.
- San-Miguel-Ayanz, J., Durrant, tracy, Boca, R., Libertà, G., Branco, A., De rigo, D., Ferrari, D., Maianti, P., Artes Vivancos, T., Löffler, P., Nuijten, D., Leray, T., Costa, H., Lana, F., Nuijten, D., and Ahlgren, A. C.: Forest Fires in Europe, Middle East and North Africa 2017, Joint Reserach Centre of the European Comission, Ispra, Italy, 2018.

- San-Miguel-Ayanz, J., Durrant, tracy, Boca, R., Libertà, G., Branco, A., De rigo, D., Ferrari, D., Maianti, P., Artes Vivancos, T., Pfeiffer, H., Loffler, P., Nuijten, D., Leray, T., and Jacome Felix Oom, D.: Forest Fires in Europe, Middle East and North Africa 2018, Joint Reserach Centre of the European Comission, Ispra, Italy, 2019.
- Scheffer, M., Carpenter, S. R., Dakos, V., and van Nes, E. H.: Generic Indicators of Ecological Resilience: Inferring the Chance of a Critical Transition, Annu. Rev. Ecol. Evol. Syst., 46, 145–167, https://doi.org/10.1146/annurev-ecolsys-112414-054242, 2015.
- Schelhaas, M. J., Nabuurs, G. J., and Schuck, A.: Natural disturbances in the European forests in the 19th and 20th centuries, Glob. Change Biol., 9, 1620–1633, https://doi.org/10.1046/j.1365-2486.2003.00684.x, 2003.
- Schuldt, B., Buras, A., Arend, M., Vitasse, Y., Beierkuhnlein, C., Damm, A., Gharun, M., Grams, T. E. E., Hauck, M., Hajek, P., Hartmann, H., Hilbrunner, E., Hoch, G., Holloway-Phillips, M., Körner, C., Larysch, E., Lübbe, T., Nelson, D. B., Rammig, A., Rigling, A., Rose, L., Ruehr, N. K., Schumann, K., Weiser, F., Werner, C., Wohlgemuth, T., Zang, C. S., and Kahmen, A.: A first assessment of the impact of the extreme 2018 summer drought on Central European forests, Basic Appl. Ecol., 45, 86–103, https://doi.org/10.1016/j.baae.2020.04.003, 2020.
- Seager, R., Hooks, A., Williams, A. P., Cook, B., Nakamura, J., and Henderson, N.: Climatology, Variability, and Trends in the U.S. Vapor Pressure Deficit, an Important Fire-Related Meteorological Quantity, J. Appl. Meteorol. Clim., 54, 1121–1141, https://doi.org/10.1175/JAMC-D-14-0321.1, 2015.
- Sebald, J., Senf, C., Heiser, M., Scheidl, C., Pflugmacher, D., and Seidl, R.: The effects of forest cover and disturbance on torrential hazards: Large-scale evidence from the Eastern Alps, Environ. Res. Lett., 14, 114032, https://doi.org/10.6084/m9.figshare.9758891.v1, 2019.
- Sebald, J., Senf, C., and Seidl, R.: Human or natural? Landscape context improves the attribution of forest disturbances mapped from Landsat in Central Europe, Remote Sens. Environ., 262, 112502, https://doi.org/10.1016/j.rse.2021.112502, 2021.
- Seidl, R., Schelhaas, M.-J., and Lexer, M. J.: Unraveling the drivers of intensifying forest disturbance regimes in Europe, Glob. Change Biol., 17, 2842–2852, https://doi.org/10.1111/j.1365-2486.2011.02452.x, 2011.
- Seidl, R., Schelhaas, M. J., Rammer, W., and Verkerk, P. J.: Increasing forest disturbances in Europe and their impact on carbon storage, Nat. Clim. Change, 4, 806–810, https://doi.org/10.1038/nclimate2318, 2014.
- Seidl, R., Thom, D., Kautz, M., Martin-Benito, D., Peltoniemi, M., Vacchiano, G., Wild, J., Ascoli, D., Petr, M., Honkaniemi, J., Lexer, M. J., Trotsiuk, V., Mairota, P., Svoboda, M., Fabrika, M., Nagel, T. A., and Reyer, C. P. O.: Forest disturbances under climate change, Nat. Clim. Change, 7, 395–402, https://doi.org/10.1038/nclimate3303, 2017.
- Seidl, R., Honkaniemi, J., Aakala, T., Aleinikov, A., Angelstam, P., Bouchard, M., Boulanger, Y., Burton, P. J., De Grandpré, L., Gauthier, S., Hansen, W. D., Jepsen, J. U., Jõgiste, K., Kneeshaw, D. D., Kuuluvainen, T., Lisitsyna, O., Makoto, K., Mori, A. S., Pureswaran, D. S., Shorohova, E., Shubnitsina, E., Taylor, A. R., Vladimirova, N., Vodde, F., and Senf, C.: Globally consistent climate sensitivity of natural disturbances across bo-

- real and temperate forest ecosystems, Ecography, 43, 967–978, https://doi.org/10.1111/ecog.04995, 2020.
- Senf, C.: Persistent impacts of the 2018 drought on forest disturbance regimes in Europe (v1.0), Zenodo [data and code], https://doi.org/10.5281/zenodo.5342790, 2021a.
- Senf, C.: European forest disturbance map (1.1.0), Zenodo [data set], https://doi.org/10.5281/zenodo.4570157, 2021b.
- Senf, C. and Seidl, R.: Natural disturbances are spatially diverse but temporally synchronized across temperate forest landscapes in Europe, Glob. Change Biol., 24, 1201–1211, https://doi.org/10.1111/gcb.13897, 2018.
- Senf, C. and Seidl, R.: Mapping the forest disturbance regimes of Europe, Nat. Sustain., 4, 63–70, https://doi.org/10.1038/s41893-020-00609-y, 2021a.
- Senf, C. and Seidl, R.: Storm and fire disturbances in Europe: distribution and trends, Glob. Change Biol., 27, 3605–3619, https://doi.org/10.1111/gcb.15679, 2021b.

- Senf, C., Buras, A., Zang, C. S., Rammig, A., and Seidl, R.: Excess forest mortality is consistently linked to drought across Europe, Nat. Commun., 11, https://doi.org/10.1038/s41467-020-19924-1, 2020.
- Toreti, A., Belward, A., Perez-Dominguez, I., Naumann, G., Luterbacher, J., Cronie, O., Seguini, L., Manfron, G., Lopez-Lozano, R., Baruth, B., van den Berg, M., Dentener, F., Ceglar, A., Chatzopoulos, T., and Zampieri, M.: The Exceptional 2018 European Water Seesaw Calls for Action on Adaptation, Earths Future, 7, 652–663, https://doi.org/10.1029/2019EF001170, 2019.
- Trumbore, S., Brando, P., and Hartmann, H.: Forest health and global change, Science, 349, 814–818, https://doi.org/10.1126/science.aac6759, 2015.